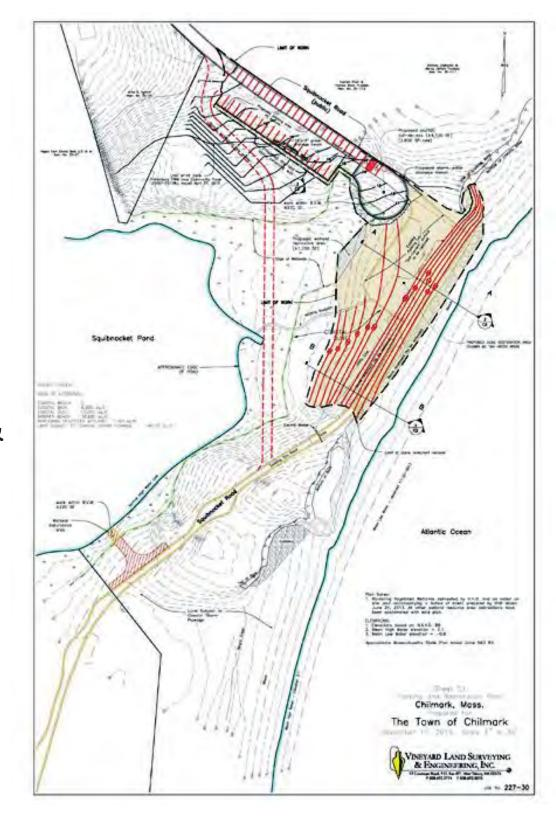
**DRI 661** Squibnocket Town Beach Parking Lot DRI 338-M2 Squibnocket Farms, Inc. Access Road & Causeway



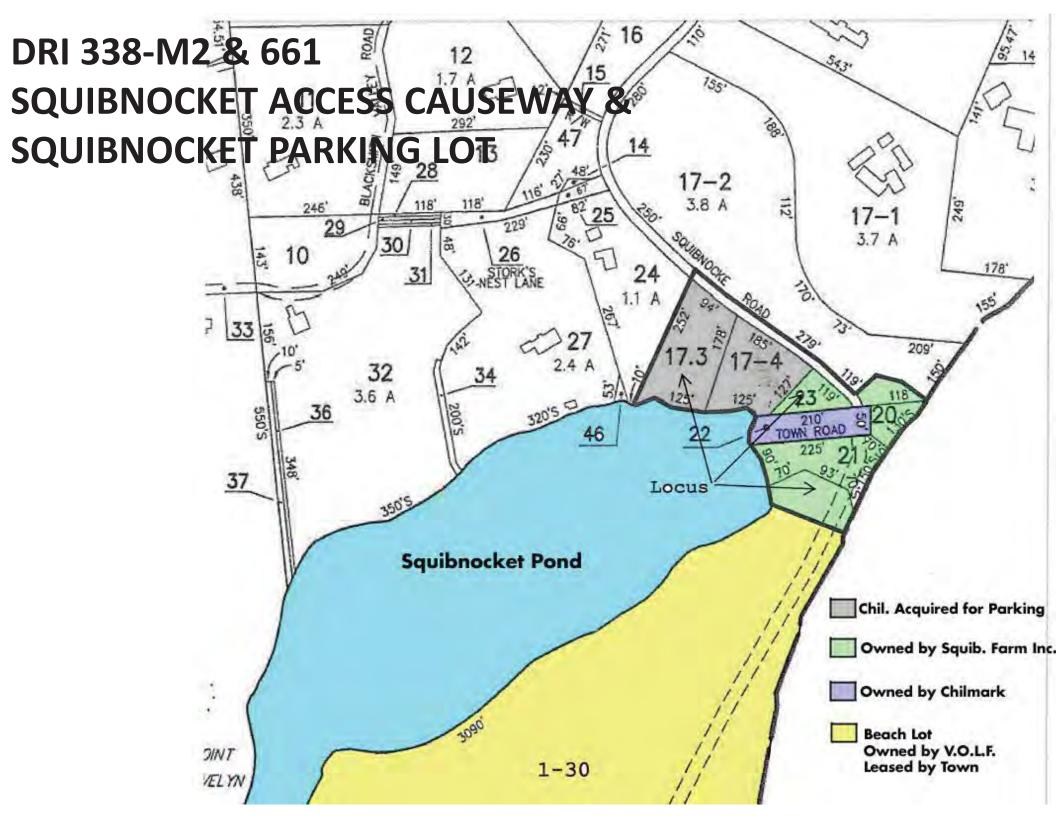
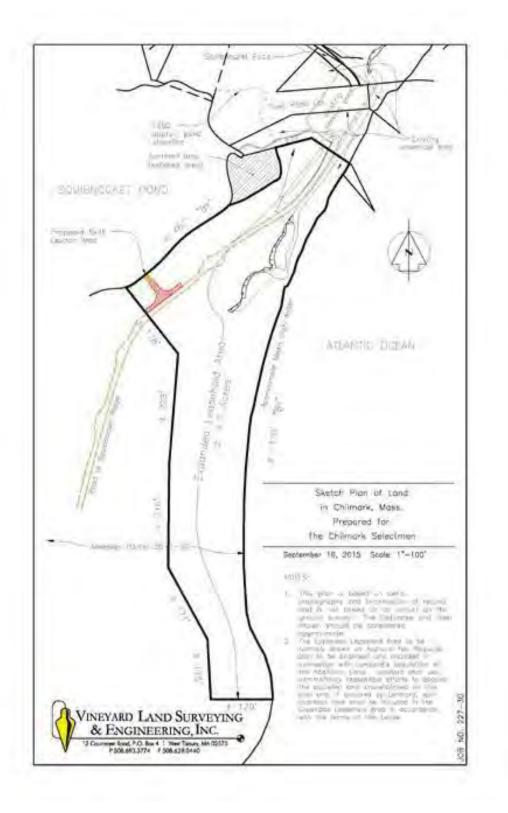








Figure 10 - Parking Concept South of Money Hill Squibnocket Beach, Chilmark, MA



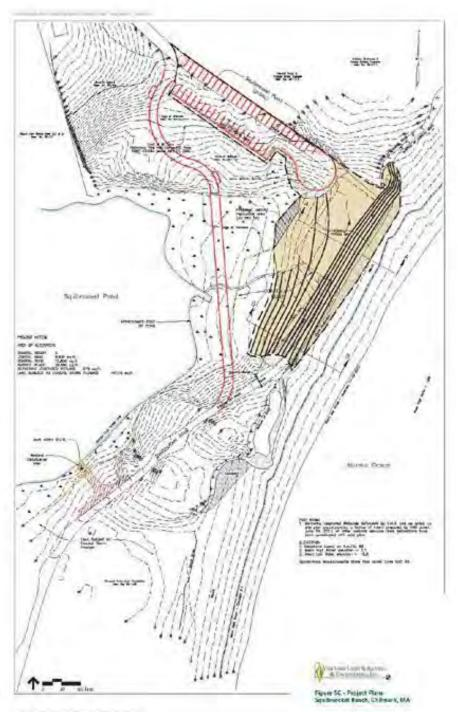


#### Alternative Access Considered

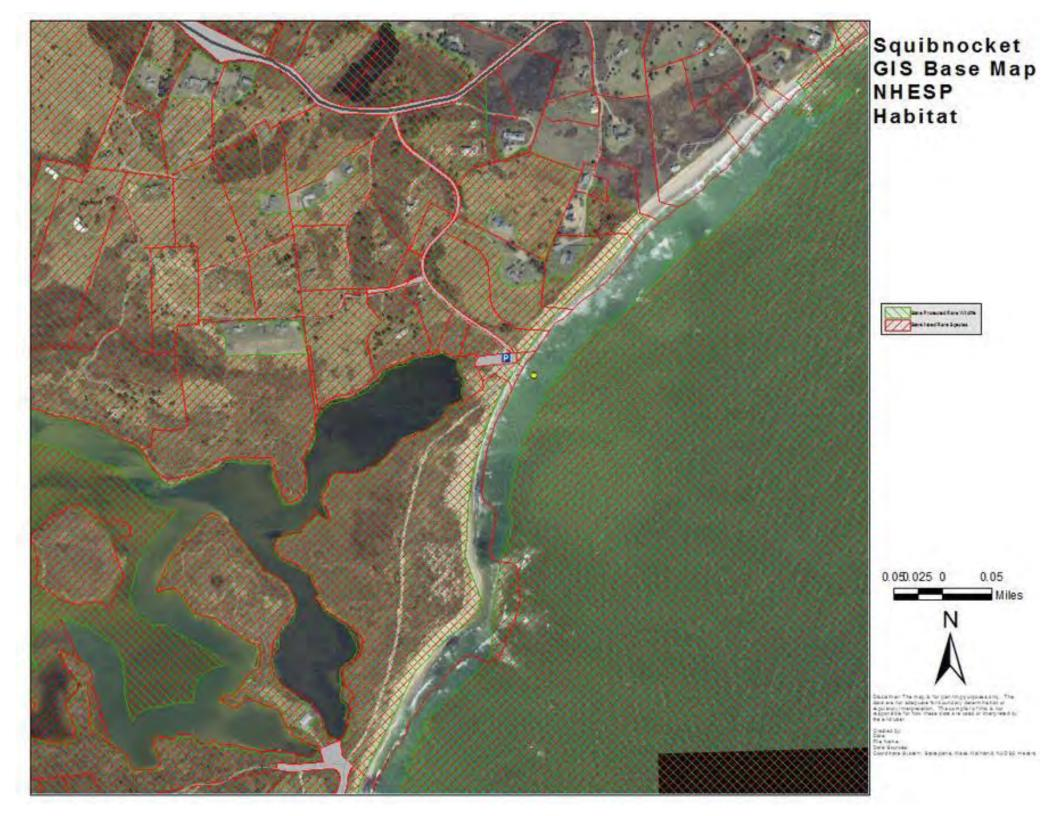


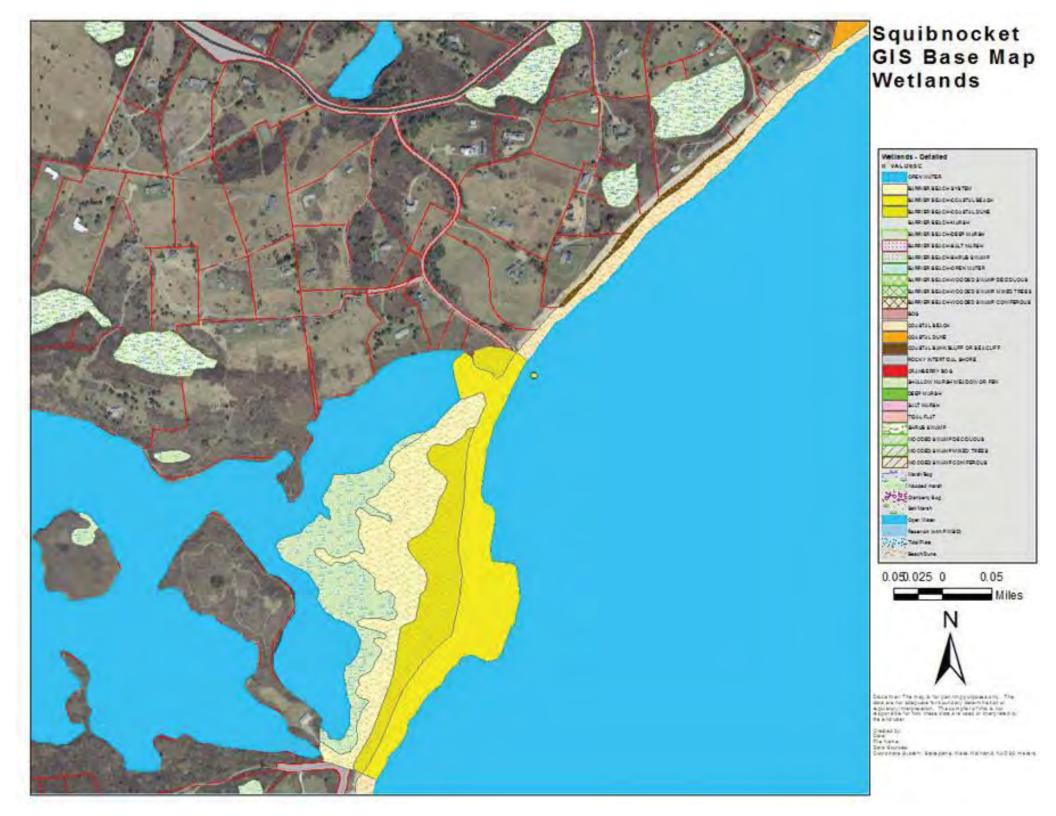
# DRI 338-M2 Causeway & Access Road









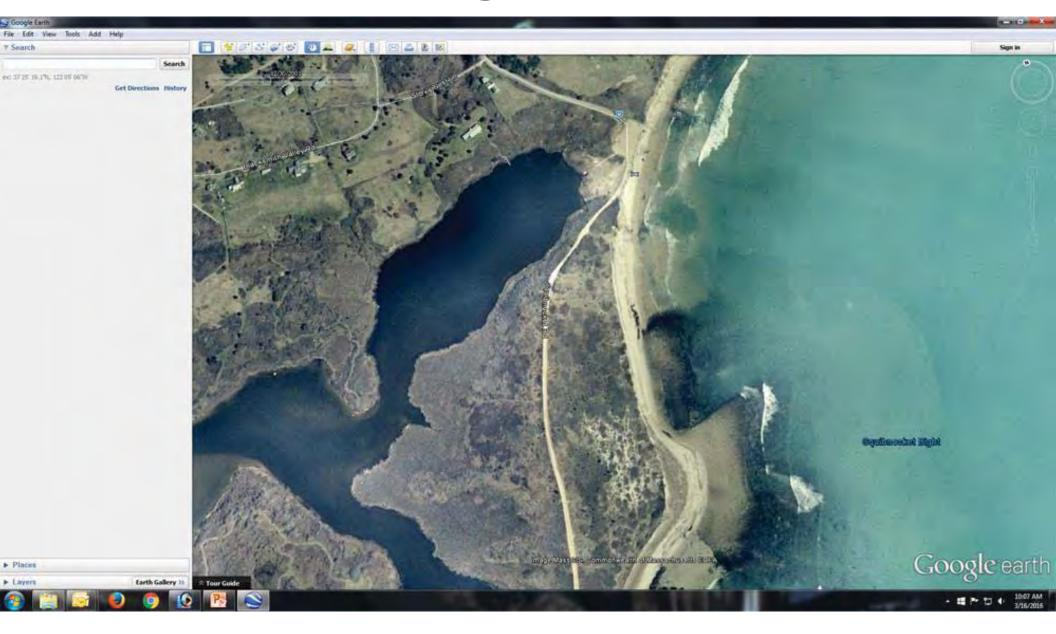


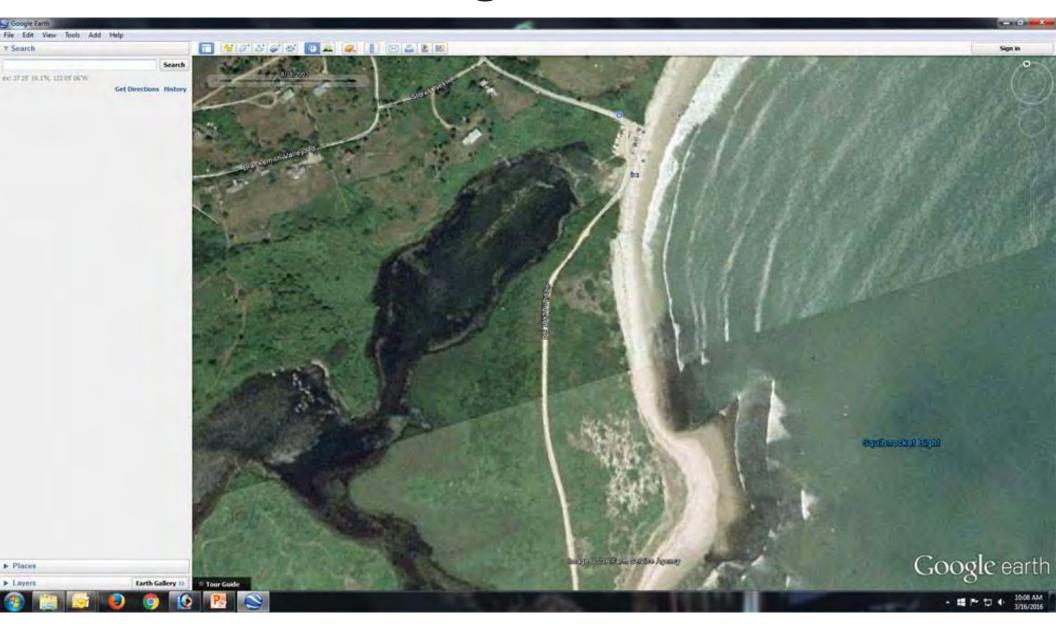


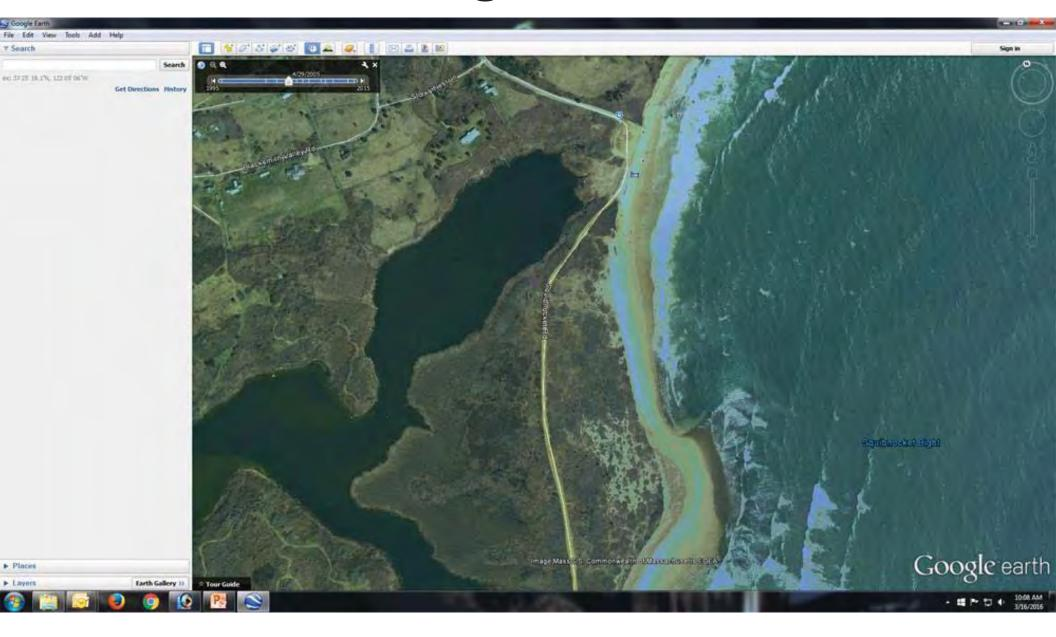


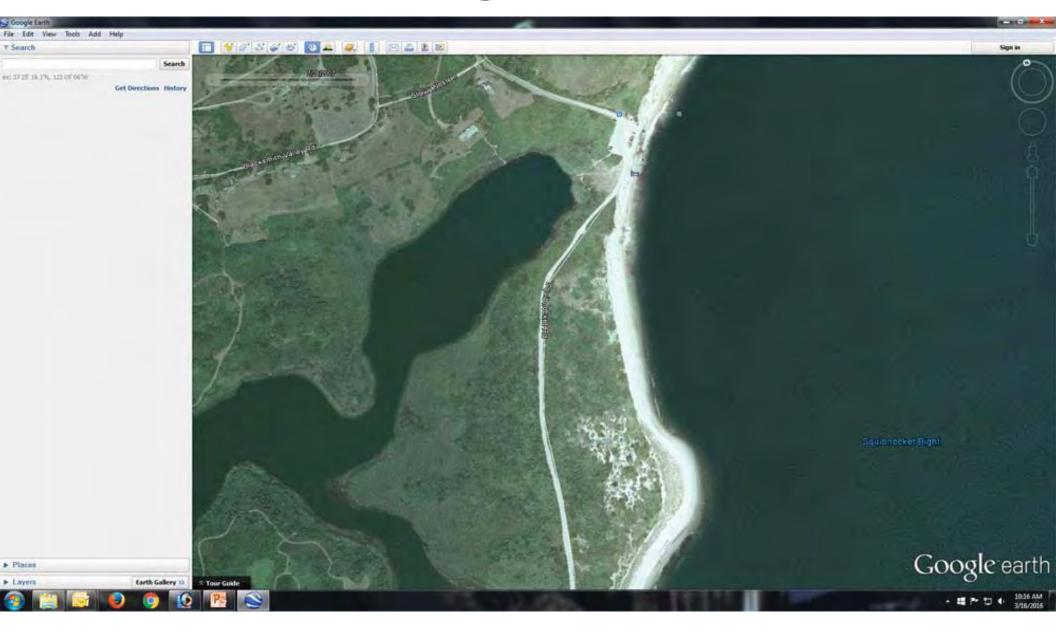


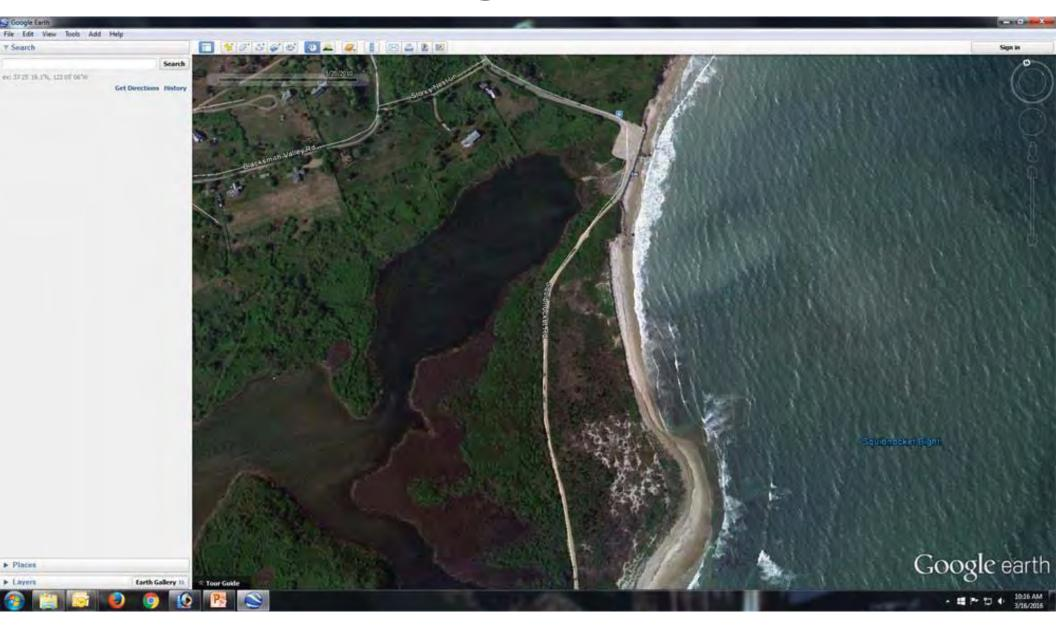


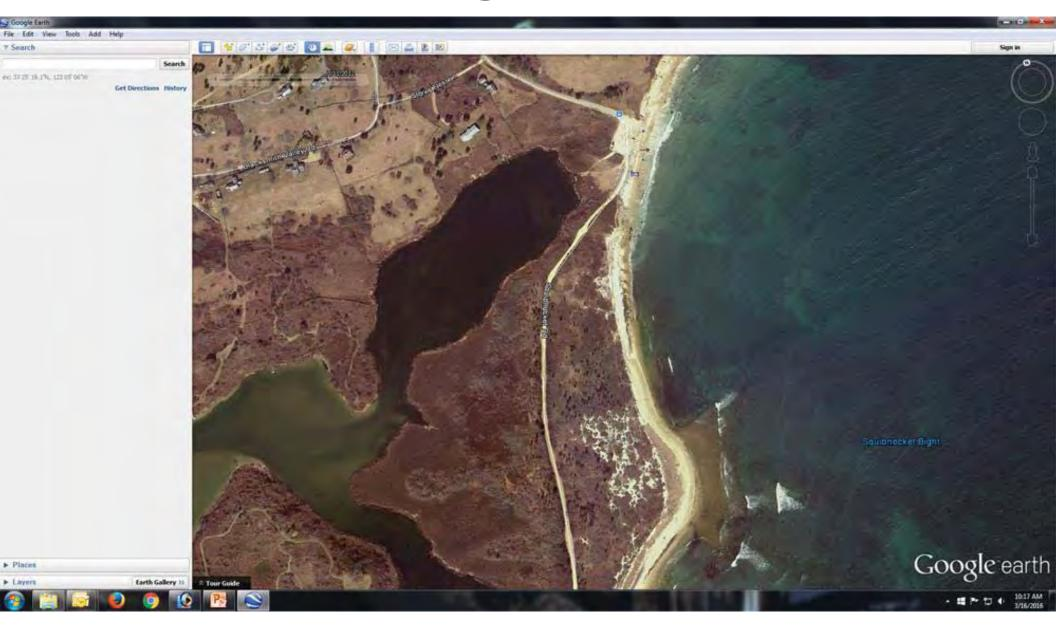


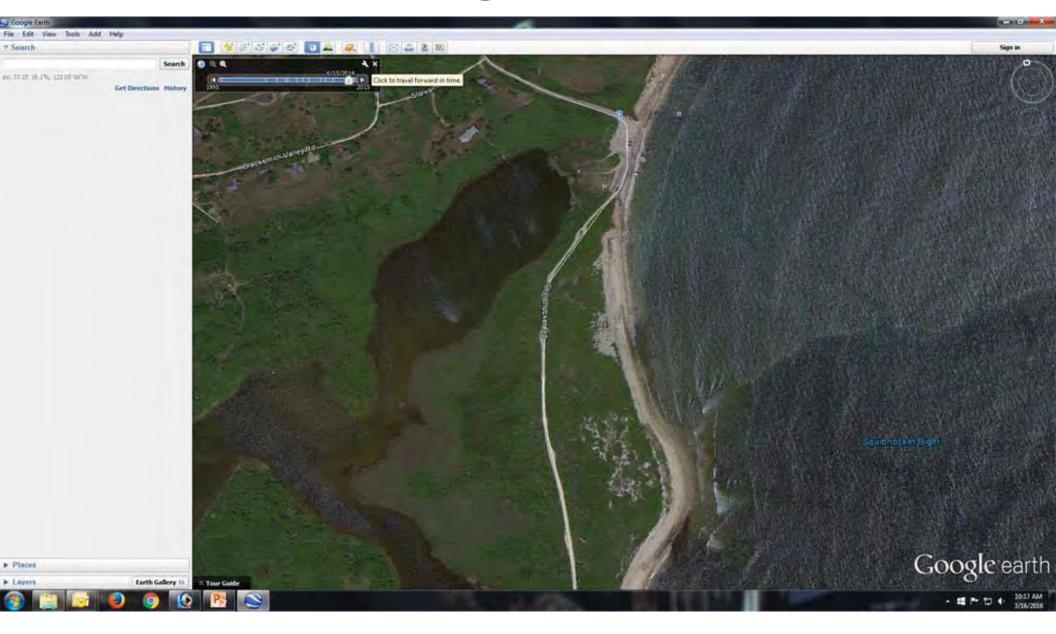


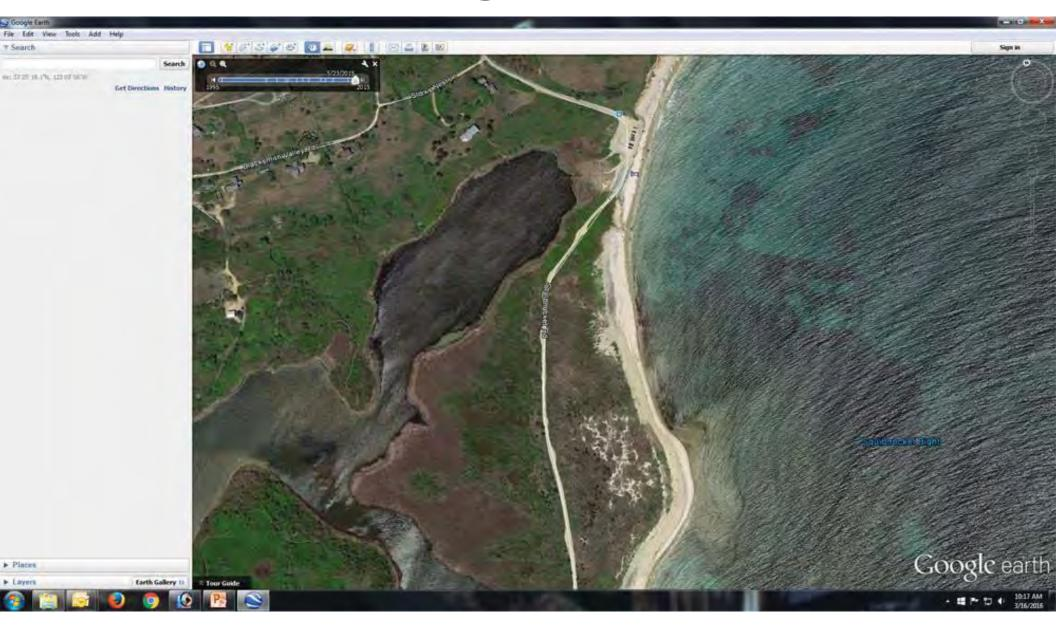

















Legend
of
Existing
Photos
submitted
by the
Applicant.
(Photos
follow)





1 - Looking south to southeast across the Existing Town Lot



2 – Looking east from adjacent property to the west



3 - Looking north to northeast from Money Hill



4 - Looking south to southeast along the existing Causeway Revetment



5 – Revetment settlement following severe storm event



6 – Parking lot debris and damage following a severe storm event





















































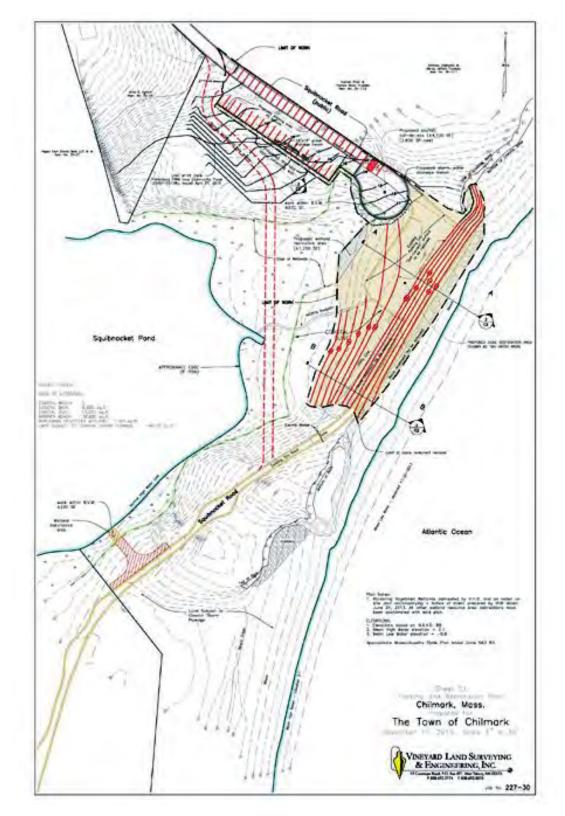


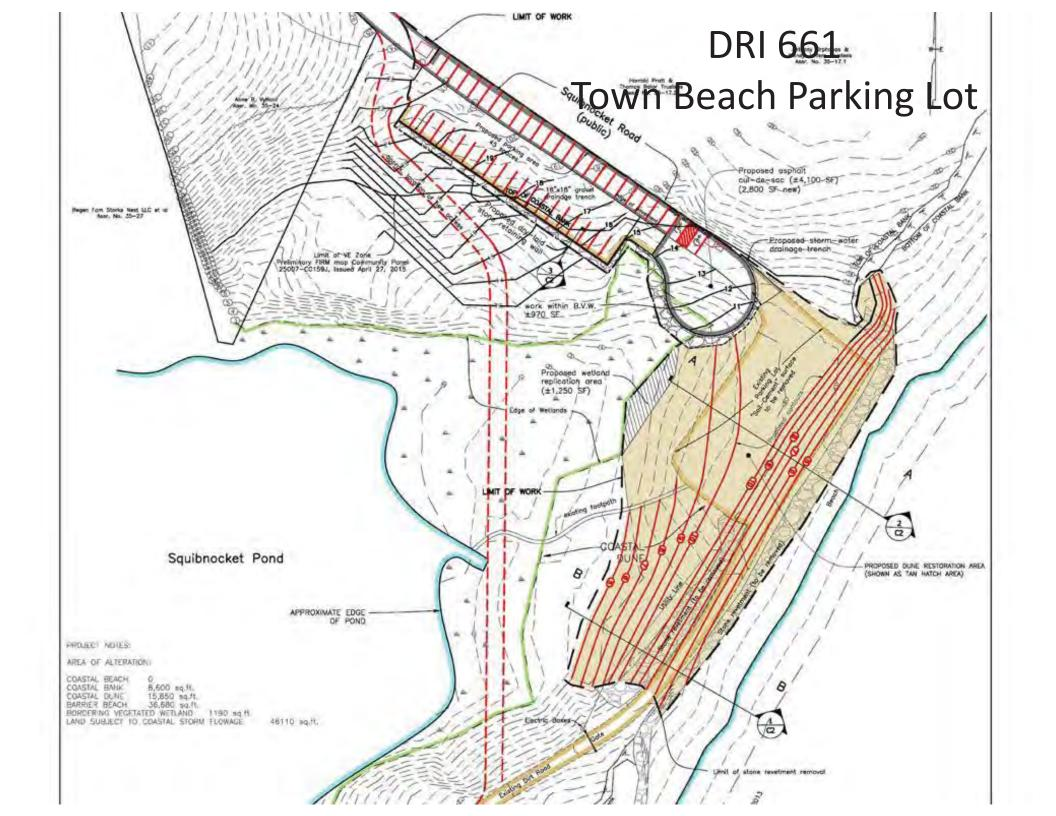




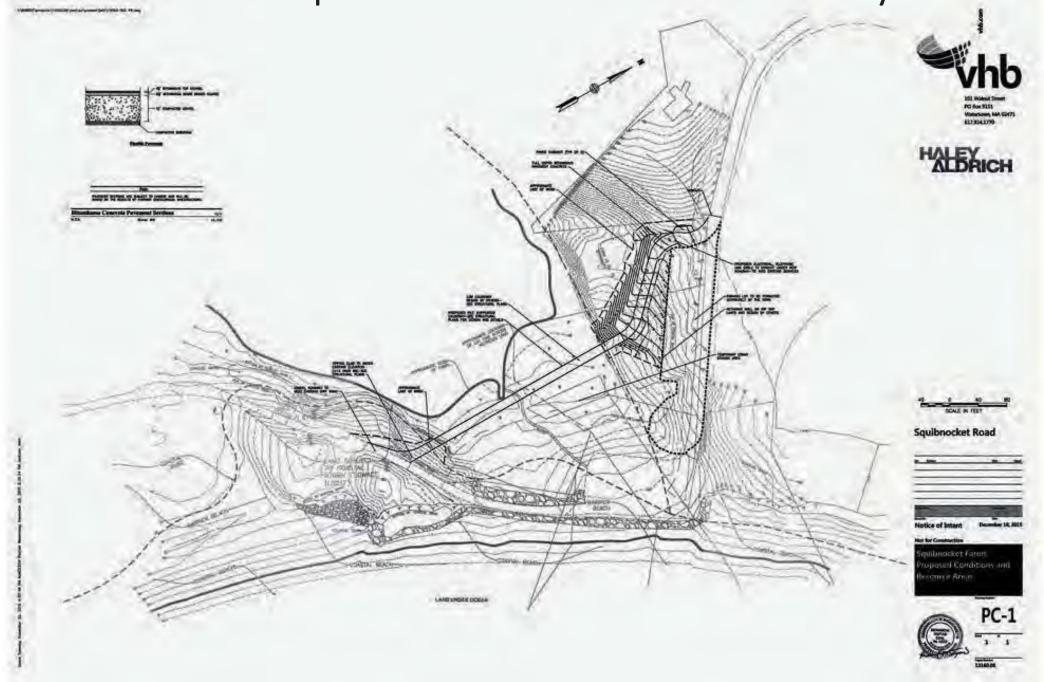


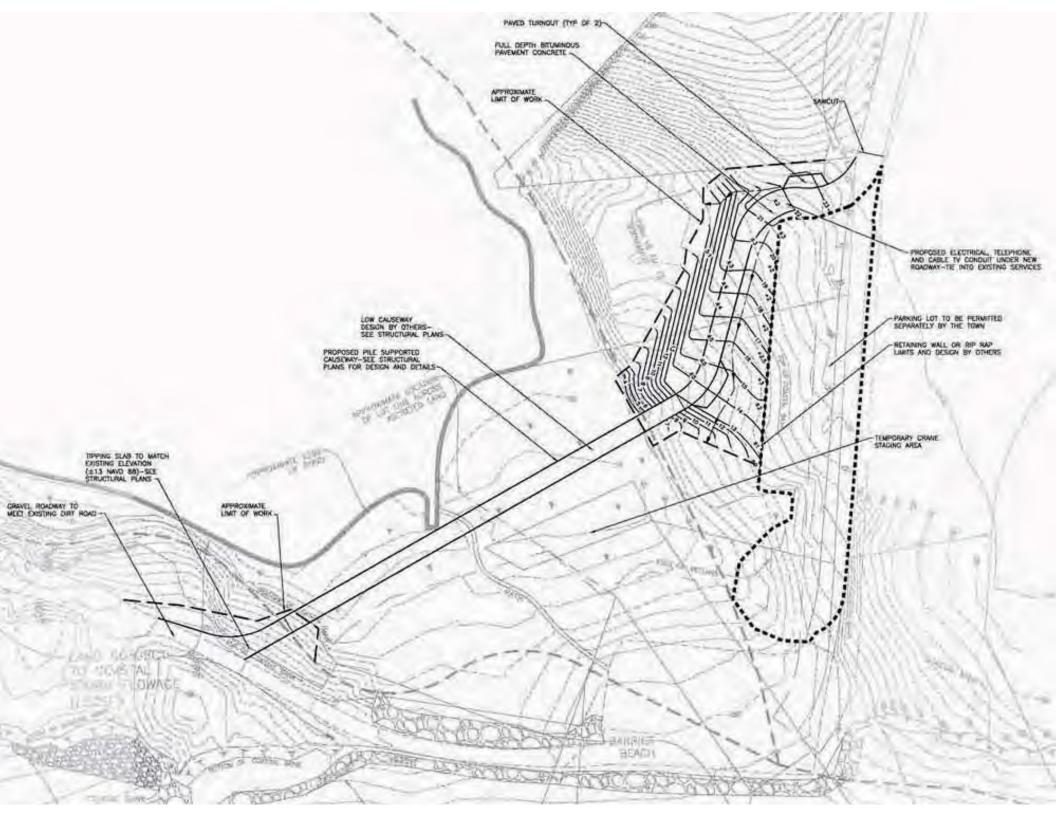
DRI 661
Town
Parking Lot
&
Skiff Launch
Plan

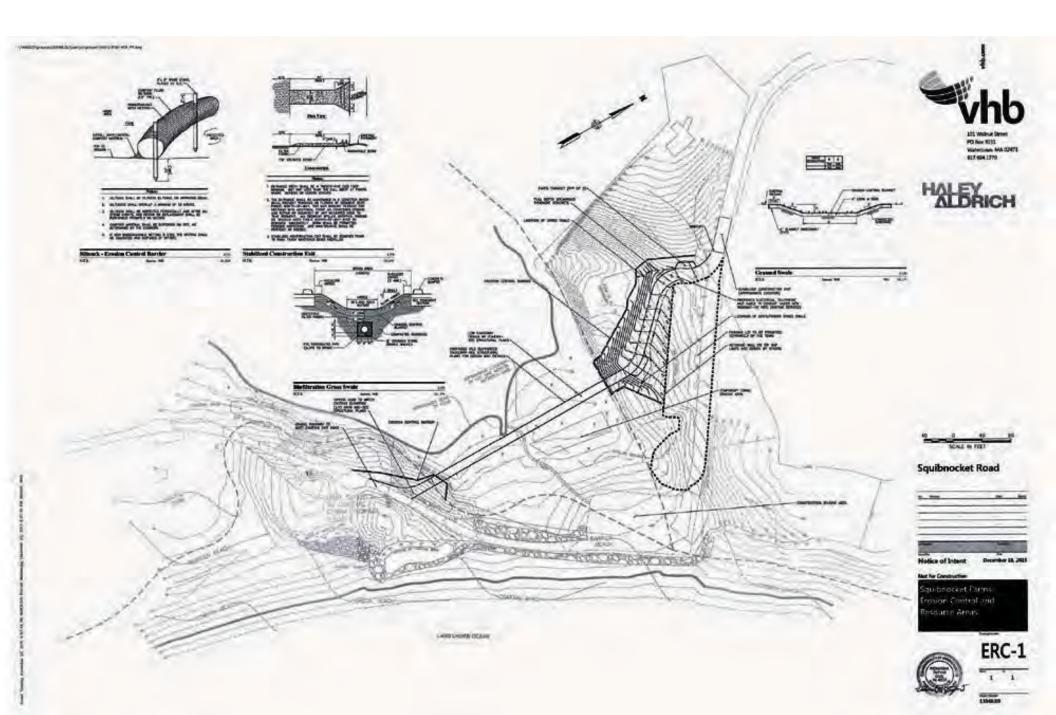


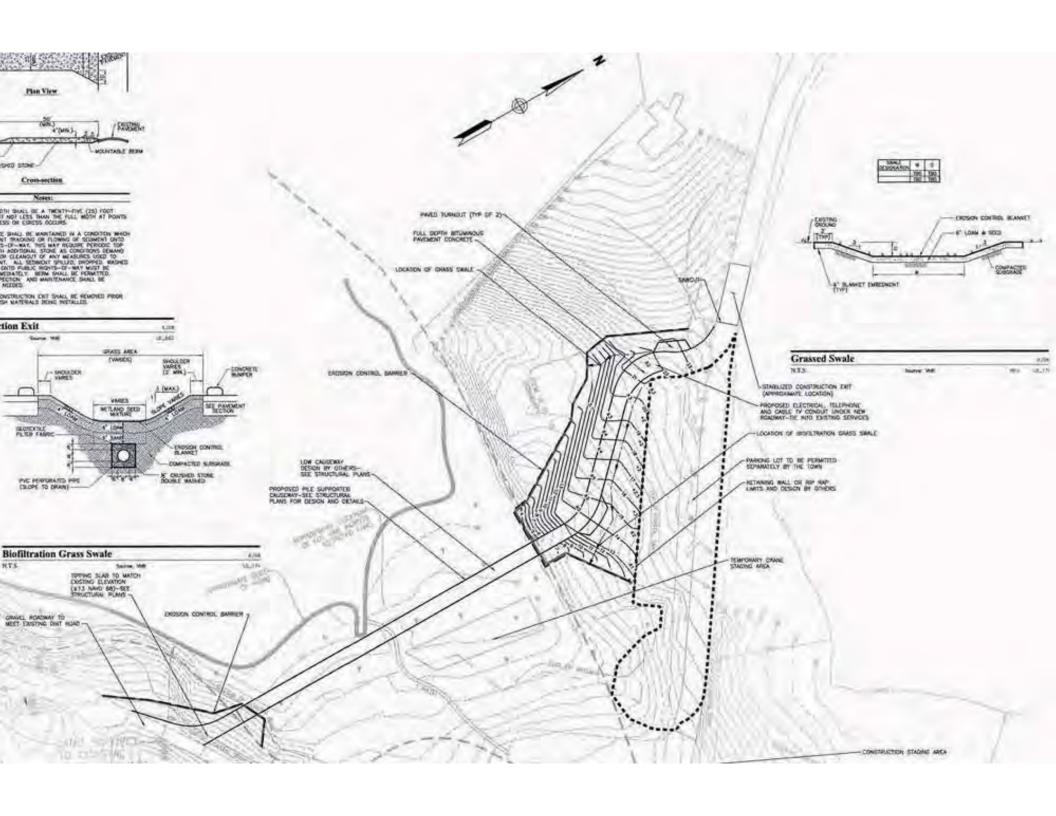


DRI 338-M2 Squibnocket Farms Access Causeway Plan

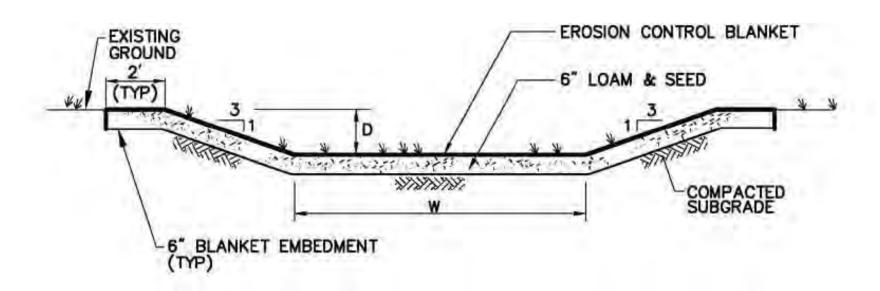








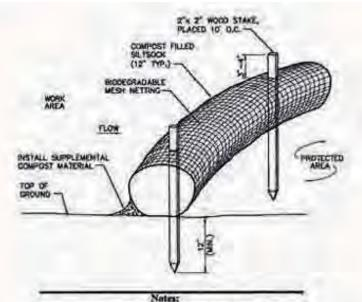
SWALE DESIGNATION	W	D
	TBD	TBD
	TBD	TBD



Grassed Swale

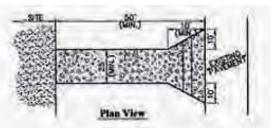
6/08

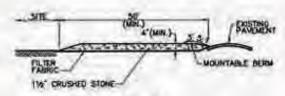
Source: VHB



- SLITSOCK SHALL BE FILTREXX SILTBOXX. OR APPROVED EQUAL.
- 2. SETSOCKS SHALL OVERLAP A MINIMUM OF 12 MOHES.
- SUTSOCK SHALL BE INSPECTED PERCONCALLY AND AFTER ALL STORM EVENTS, AND REPAIR OR REPLACEMENT SHALL BE PERFORMED PROMPTLY AS NEEDED.
- COMPOST MATERIAL SHALL BE DISPERSED ON SITE, AS DETERMINED BY THE ENGINEER.
- 5. IF NON BIODECRADABLE NETTING IS USED THE METTING SHALL BE COLLECTED AND DISPOSED OF OFFSITE

Siltsock - Erosi	on Control Barrier	4/9
NTS	Saint Will	<b>建油</b>



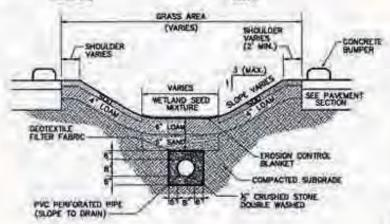


### Cross-section

## Notes:

- EXTRANCE WIDTH SHALL BE A THENTY-FIVE (25) FOOT MINIMUM, BUT NOT LESS THAN THE FULL WIDTH AT POINTS WHERE INGRESS OR EGRESS OCCURS.
- 2 THE ENTRANCE SHALL BE MAINTAINED IN A CONDITION MINCH SHALL PREVENT TRACKING OR FLOWING OF SEDMENT ONTO PLIBLIC RIGHTS—OF WAY. THIS MAY REQUIRE PERSONG TOP ORESSING WITH ADDITIONAL STONE AS CONDITIONS DEMAND AND REPAIR OR CLEANGUT OF ANY MEASURES USED TO TRAF SEDMENT. ALL SESMENDY SPILLED, DROPPED, WASHED ON TRACKED GNTO PUBLIC RIGHTS—OF—MAY MUST BE REMOVED IMMEDIATELY. BEHN SHALL BE PERMITTED. PERFORM INSPECTION. AND MAINTENANCE SHALL BE PROVIDED AS NEEDED.
- 3: STABLIZED CONSTRUCTION EXIT SHALL BE REMOVED PROOK TO FINAL FINISH MATERIALS INDIRG INSTALLED.

### Stabilized Construction Exit 1,118 NTS. HEL-842 Sauce WE



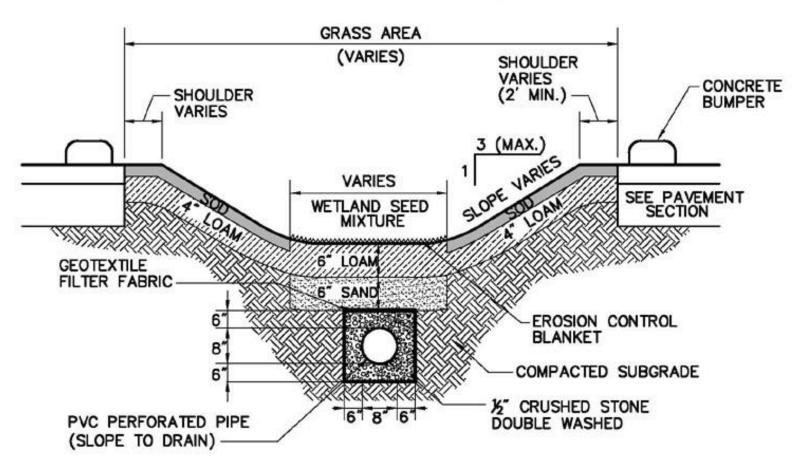
# **Stabilized Construction Exit**

6/08

LD\_682

N.T.S.

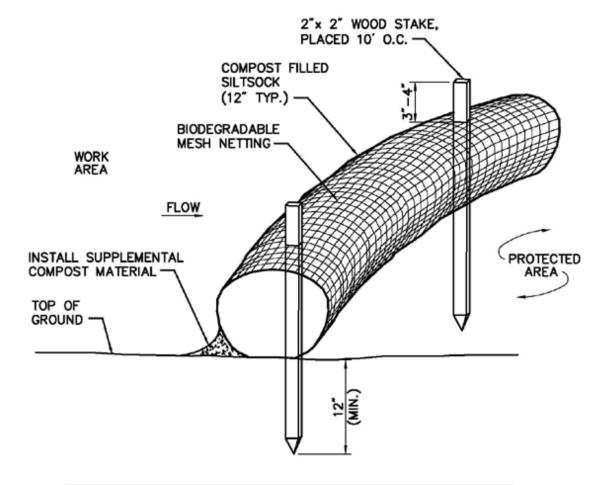
Source: VHB



## **Biofiltration Grass Swale**

6/08

N.T.S. Source: VHB LD\_174



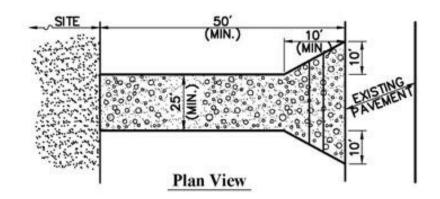
#### Notes:

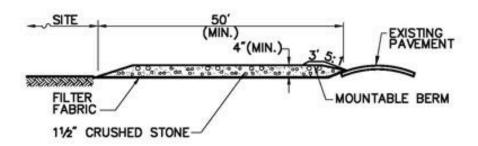
- SILTSOCK SHALL BE FILTREXX SILTSOXX, OR APPROVED EQUAL.
- 2. SILTSOCKS SHALL OVERLAP A MINIMUM OF 12 INCHES.
- SILTSOCK SHALL BE INSPECTED PERIODICALLY AND AFTER ALL STORM EVENTS, AND REPAIR OR REPLACEMENT SHALL BE PERFORMED PROMPTLY AS NEEDED.
- COMPOST MATERIAL SHALL BE DISPERSED ON SITE, AS DETERMINED BY THE ENGINEER.
- IF NON BIODEGRADABLE NETTING IS USED THE NETTING SHALL BE COLLECTED AND DISPOSED OF OFFSITE.

Siltsock - Erosion Control Barrier

8/12

N.T.S. Source: VHB LD\_658





Cross-section

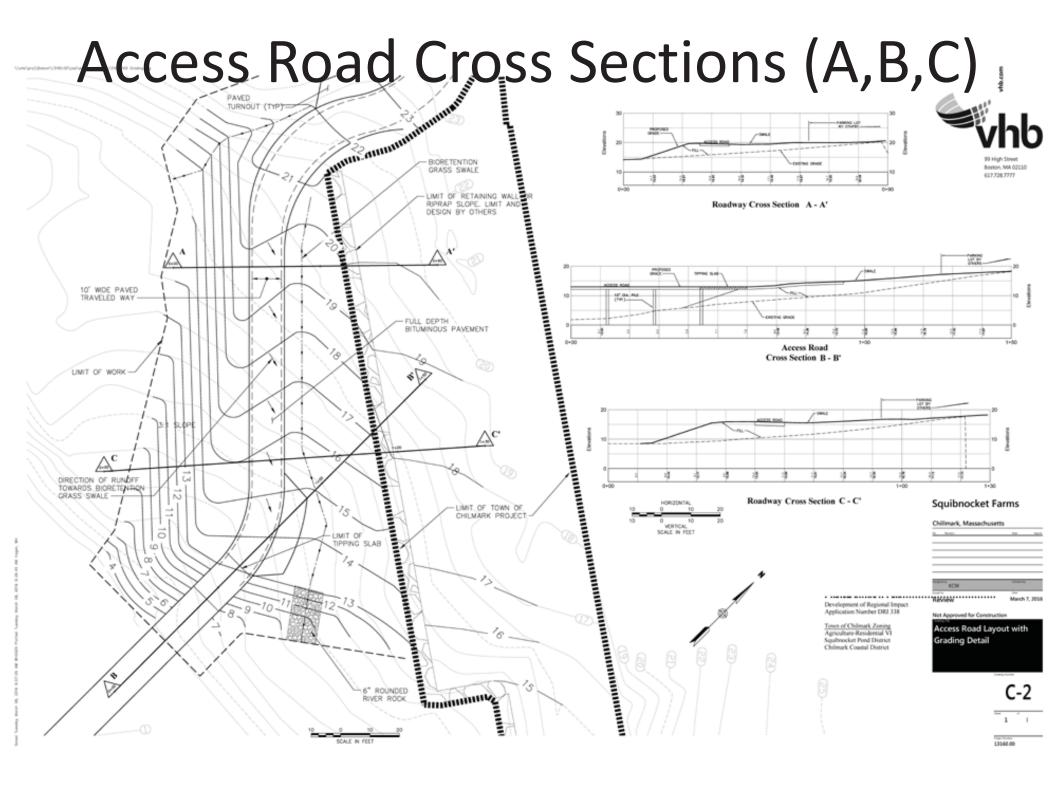
### Notes:

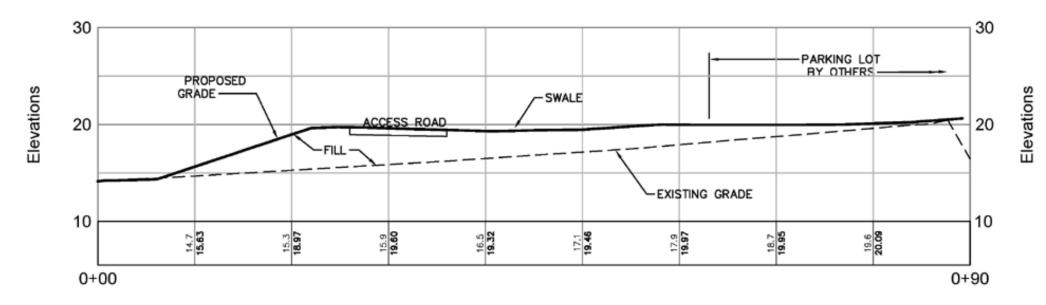
- ENTRANCE WIDTH SHALL BE A TWENTY-FIVE (25) FOOT MINIMUM, BUT NOT LESS THAN THE FULL WIDTH AT POINTS WHERE INGRESS OR EGRESS OCCURS.
- 2. THE ENTRANCE SHALL BE MAINTAINED IN A CONDITION WHICH SHALL PREVENT TRACKING OR FLOWING OF SEDIMENT ONTO PUBLIC RIGHTS—OF—WAY. THIS MAY REQUIRE PERIODIC TOP DRESSING WITH ADDITIONAL STONE AS CONDITIONS DEMAND AND REPAIR OR CLEANOUT OF ANY MEASURES USED TO TRAP SEDIMENT. ALL SEDIMENT SPILLED, DROPPED, WASHED OR TRACKED ONTO PUBLIC RIGHTS—OF—WAY MUST BE REMOVED IMMEDIATELY. BERM SHALL BE PERMITTED. PERIODIC INSPECTION AND MAINTENANCE SHALL BE PROVIDED AS NEEDED.
- STABILIZED CONSTRUCTION EXIT SHALL BE REMOVED PRIOR TO FINAL FINISH MATERIALS BEING INSTALLED.

Stabilized Construction Exit

6/08

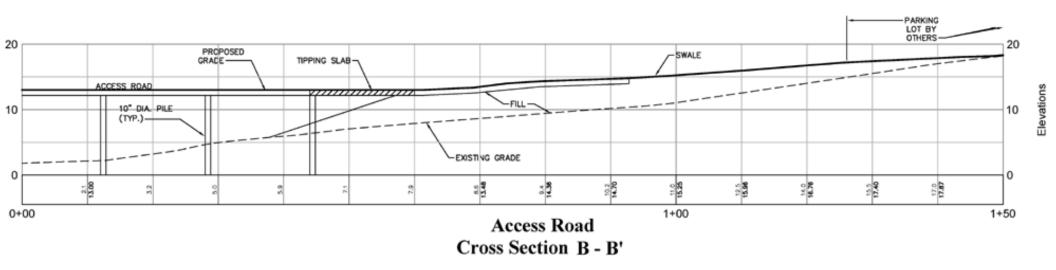
N.T.S. Source: VHB LD\_682

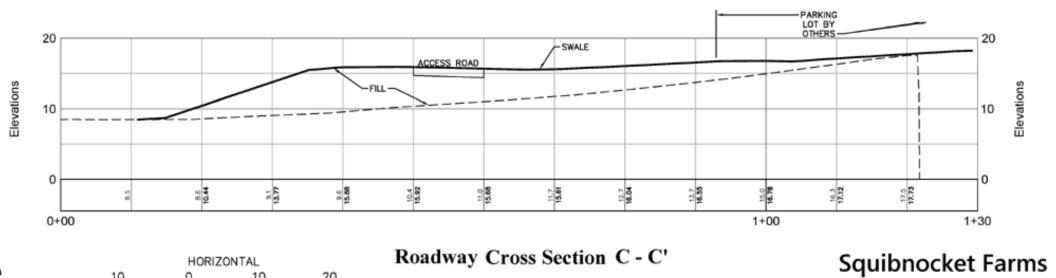




Roadway Cross Section A - A'

### Roadway Cross Section A - A

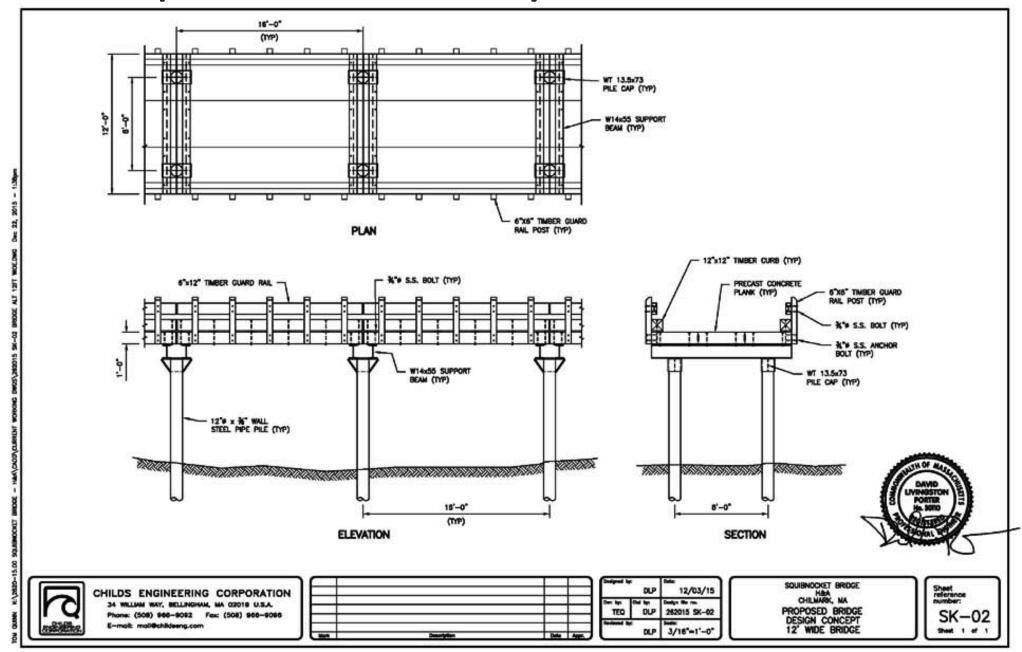




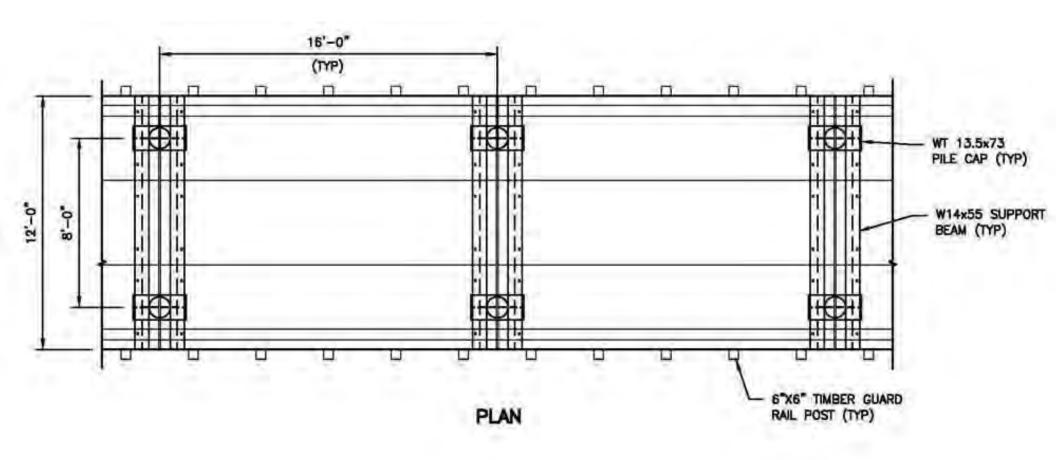
Chillmark Massachusetts

HORIZONTAL

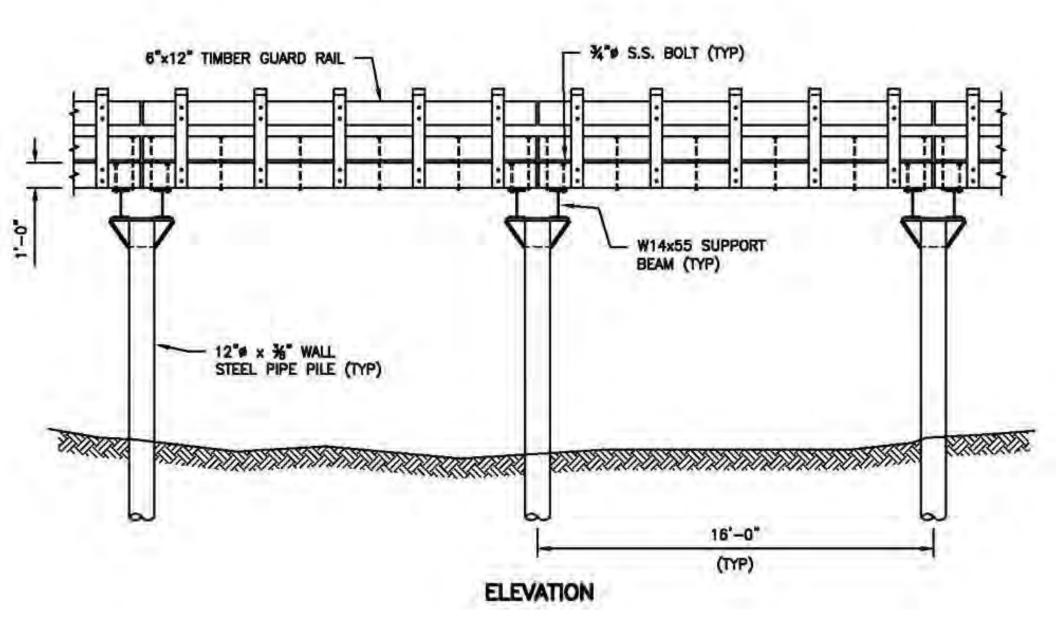
## Proposed Causeway Plan & Sections



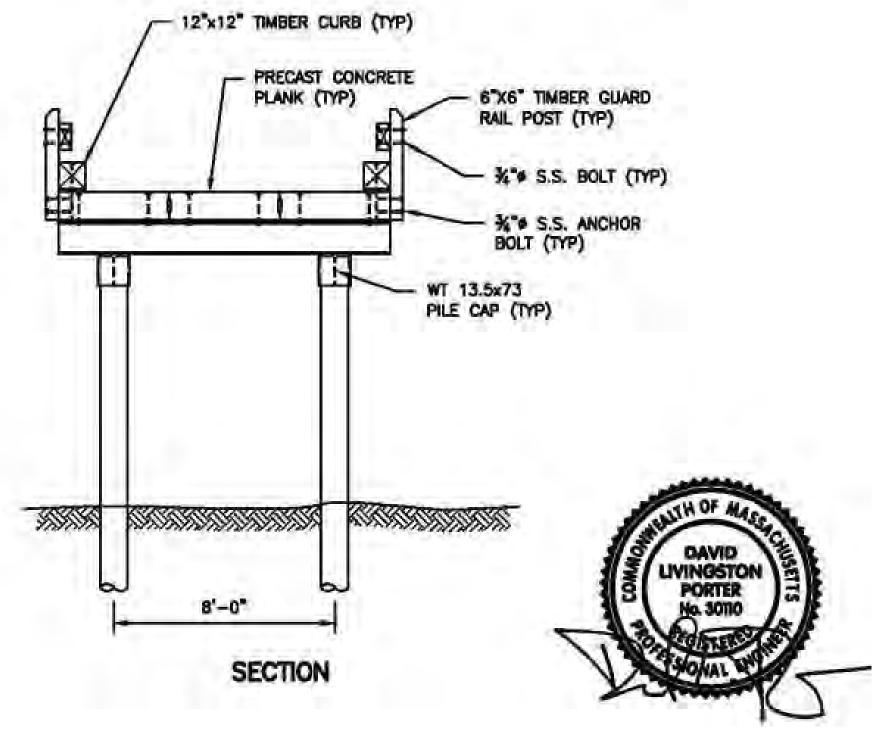
## Plan View of Proposed Causeway



## **Elevation of Proposed Causeway**

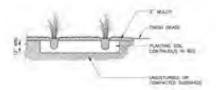


## Section of Proposed Causeway



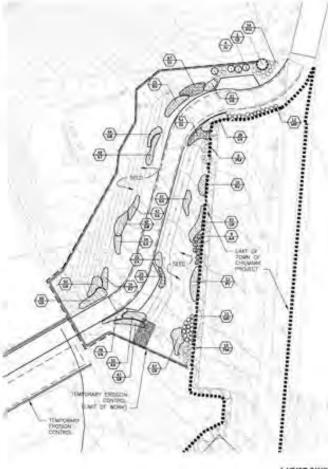
Shrub Bed Planting SYb.





#### Perennial & Native Grass Planting 3.74

**FLANT SCHIDULE** 









Squibnocket Road

V THE PARTY OF THE Development of Regional Impact Application Number (MIT 338

Tron of Chimus Zorusy Agreedury-Readonted VI Squibrooket Fund District Chimusk Copual District

Sheet May proof the 6 to	carto instituti biti	District In Printers	Committee of species
		MATERIAL STREET, OF MICH.	

Life Street (profession) great as Switzgram (San) Stans Tubbe Register Switzgram (San) (San) or great

Paracim enginer Septatur rotera Dasdrangus Naciona Davistra sposs

Antonia mobile despression mosquelle Carte permisente per la carte de la carte

Various Percent (verticating Percent Acids Indige I

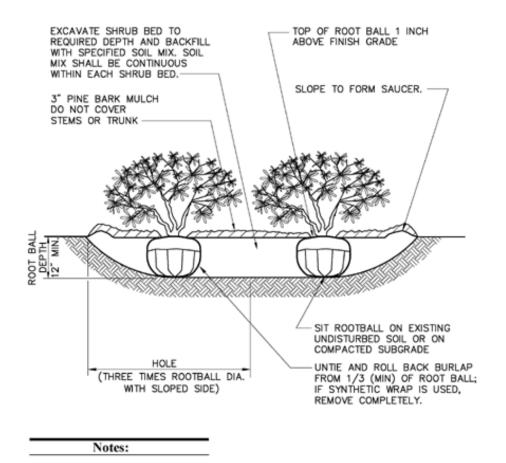
Squibnocket Farms Proposed Planting Plan

Notice of Intent

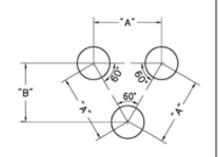
L-1

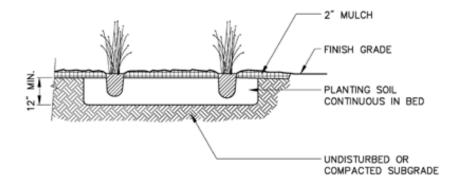
March X 2016

| 10/80 00



	PLANT SPACING ("A")	ROW SPACING ("B")	
	6 IN. O.C.	5 IN. O.C.	
	8 IN. O.C.	7 IN. O.C.	
	10 IN. O.C.	8-1/2 IN. O.C.	
	12 IN. O.C.	10-1/2 IN. O.C.	B_
	15 IN. O.C.	13 IN. O.C.	
ĺ	18 IN. O.C.	16 IN. O.C.	





Shrub Bed Planting		6/08
N.T.S.	Source: VHB	LD_601

 LOOSEN ROOTS AT THE OUTER EDGE OF ROOTBALL OF CONTAINER GROWN SHRUBS.

Perennial &	& Native Grass Planting	11/09
NTS	Source: VHB	ID 618

hb\proj\Boston\13160.00\graphics\FIGURES\ShadowStudy.indd p2 12/16/15

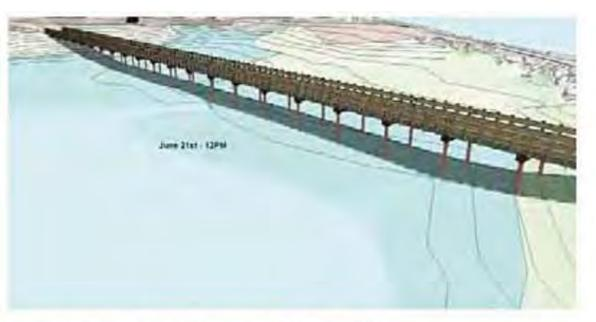


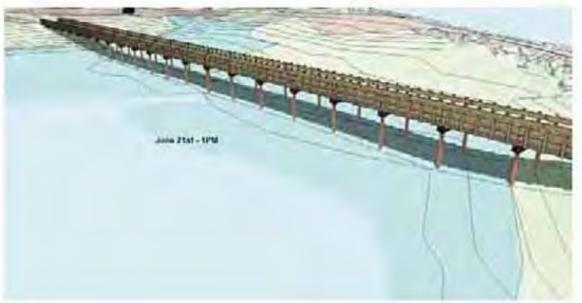
# Shadow Study of Causeway

Time	10:00 AM
Sun	1,522 SF (36%)
	2,649 SF
Total	4,171 SF



Time	11:00 AM
Sun	582 SF (14%)
Shade	3,589 SF
Total	4,171 SF





Time	12:00 PM
Sun	0 SF (0%)
Shade	4,171 SF
Total	4,171 SF

# Shadow Study of Causeway

Time	1:00 PM
Sun	1,139 SF (27%)
Shade	1,032 SF
Total	4,171 SF



Figure 12 - Shadow Study - June 21st Squibnocket Beach, Chilmark, MA



Time	6:00 AM
Sun	4,171 SF (100%)
Shade	O S F
Total	4,171 SF



Time	7:00 AM
Sun	4,171 SF (100%)
Shade	O SF
Total	4,171 SF



Time	8:00 AM
Sun	3,966 SF (95%)
Shade	205 SF
Total	4,171 SF



Time	9:00 AM
Sun	2,668 SF (64%)
Shade	1,503 SF
Total	4,171 SF



Figure 11 - Shadow Study - June 21st Squibnocket Beach, Chilmark, MA

# Before



Existino

## After



Proposed

# Before



Existing

# After



Propose







Proposed









Figure 2 – Aerial Map Squibnocket Beach, Chilmark, MA

Source: MassGIS, VHB











1,000 Feet

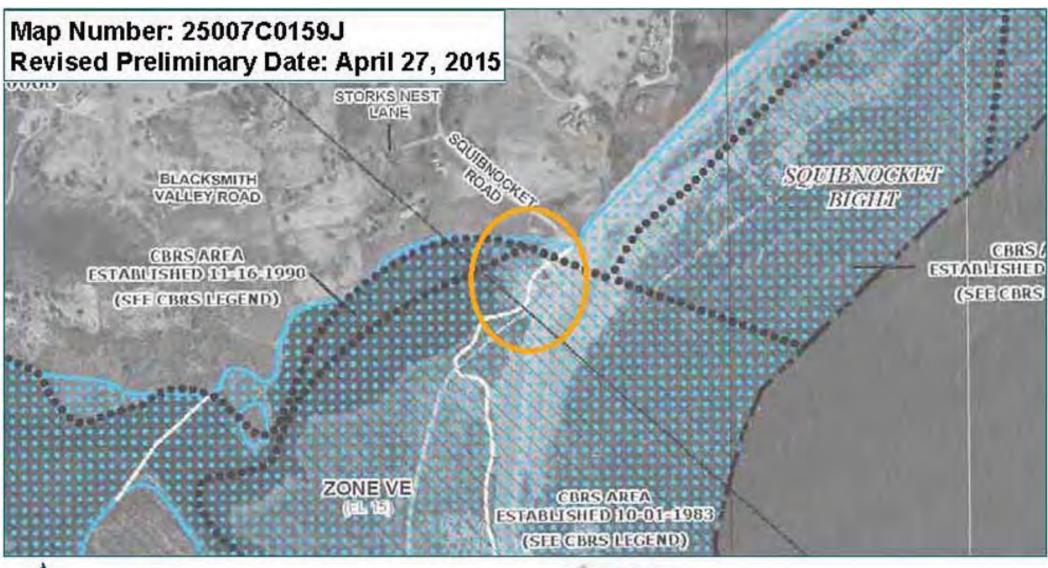
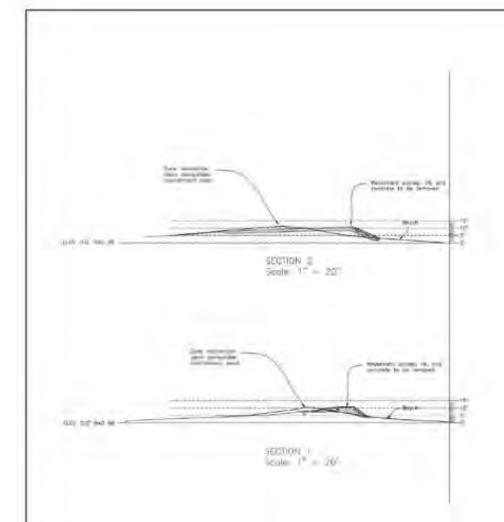
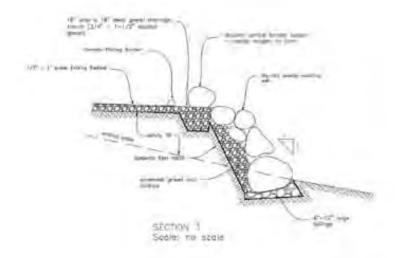






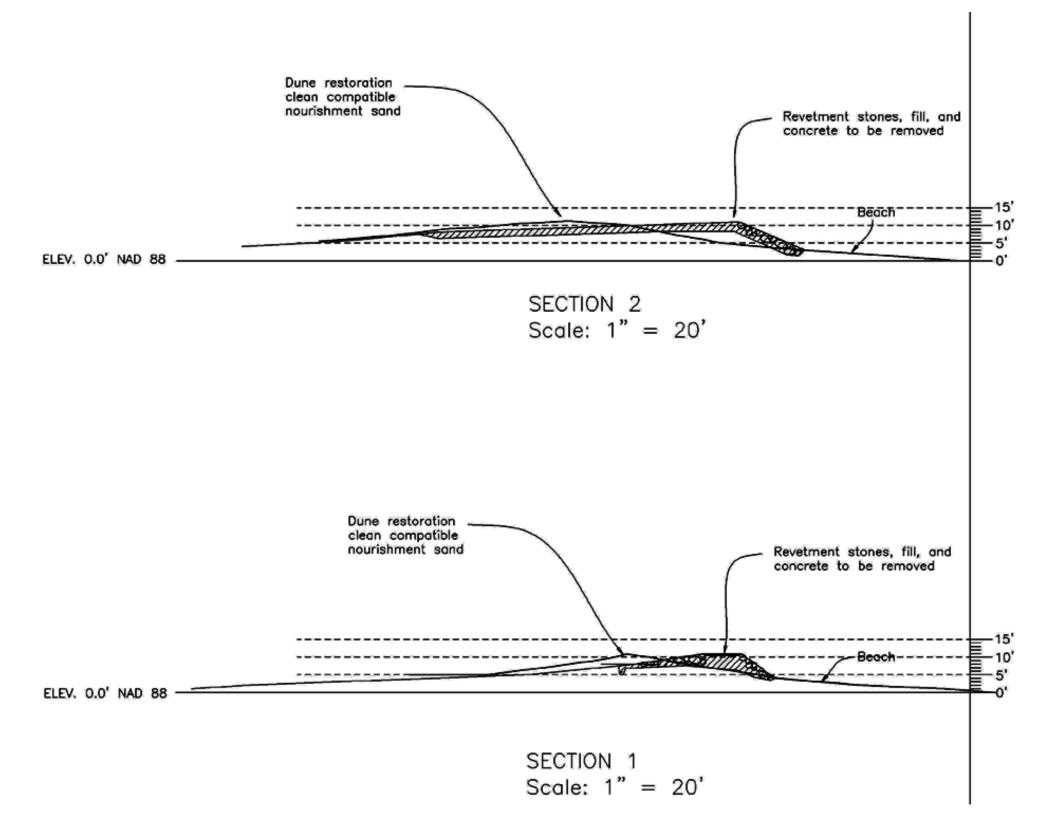
Figure 5- FEMA Flood Insurance Rate Maps Squibnocket Beach, Chilmark, MA



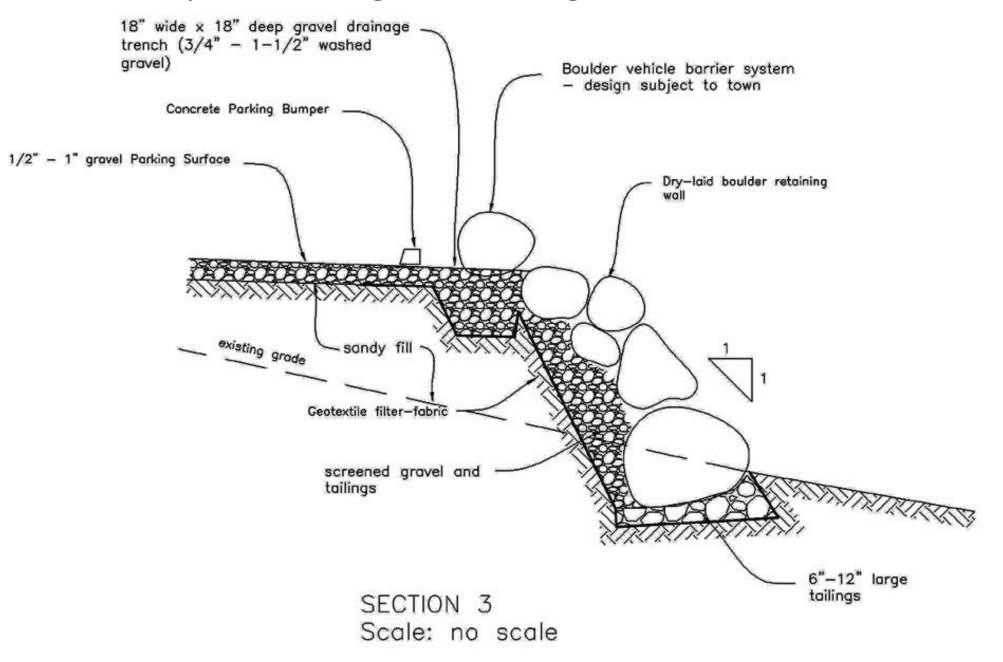


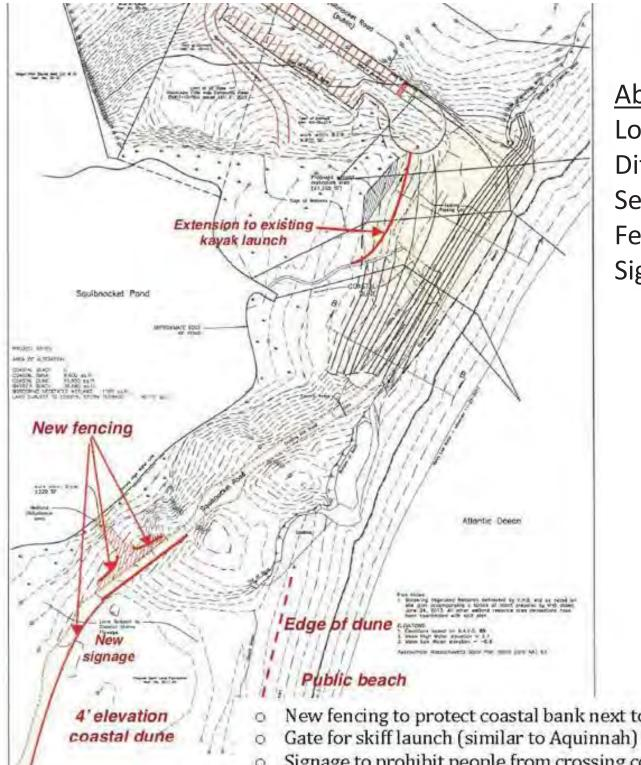
Sheel Constitution Plans
Chilmark, Mass.
Prepared for
Town of Chilmark
Scale T1 = 301
December 17, 2015





### Proposed Parking Lot Retaining Wall and Swale Section





### **Abutters Suggestions**

Lower Causeway 2' Different Railings (lower 2') Separate Skiff & Kayak Launch Fencing at Skiff Launch Signage to stay off dunes

- New fencing to protect coastal bank next to skiff launch (both sides
- Signage to prohibit people from crossing coastal dune

Abutters Image re: Railings

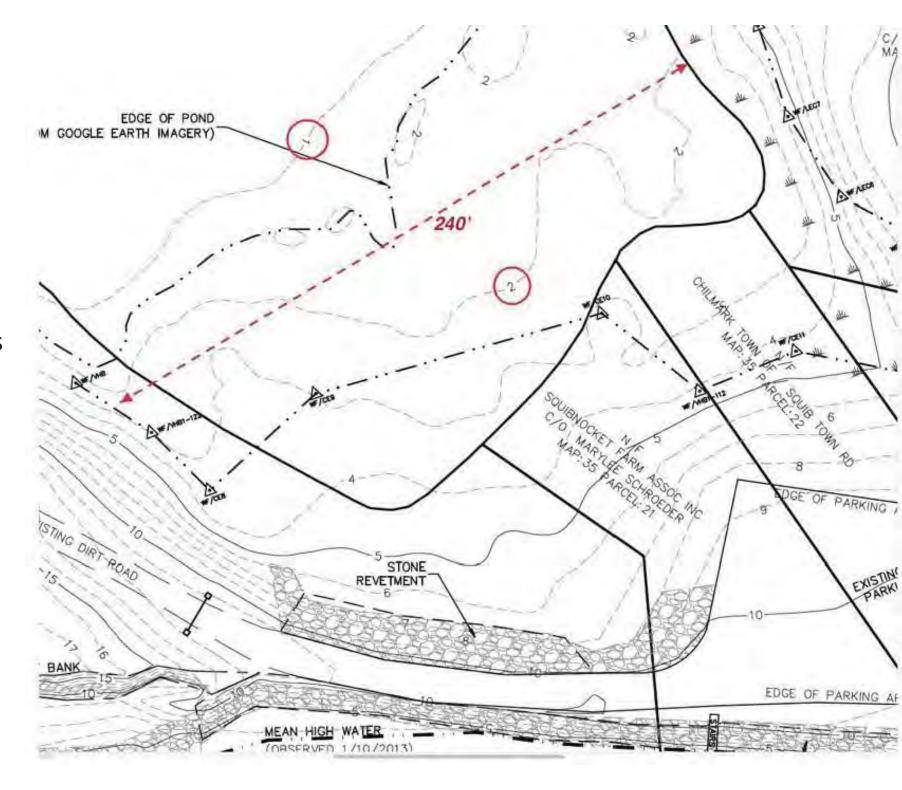
Causeway Railing: Existing railing adds significant mass to structure.



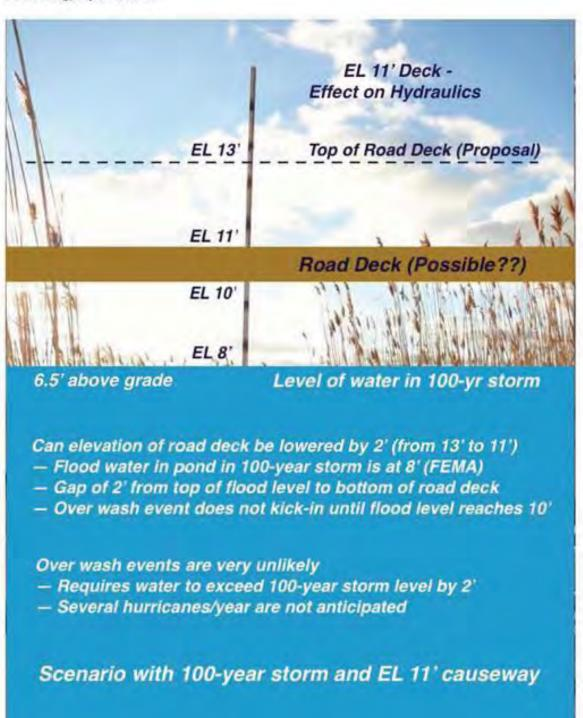
Menemsha railing on new causeway is lighter, more 'see through, and less obtrusive.




Abutters
Image:
Base
Elevations



### Flooding/Hydraulics



Abutters Image:



Abutters Image